

# **Cycle routes on Bradford Street** and A45 corridor

Online consultation briefing session 10 November 2021





## **Agenda**

- Welcome & introductions
- Context
- Building Birmingham's cycle network
- Pop-up routes
  - Bradford Street
  - A45 corridor
- Phase 2 proposals
- Have your say



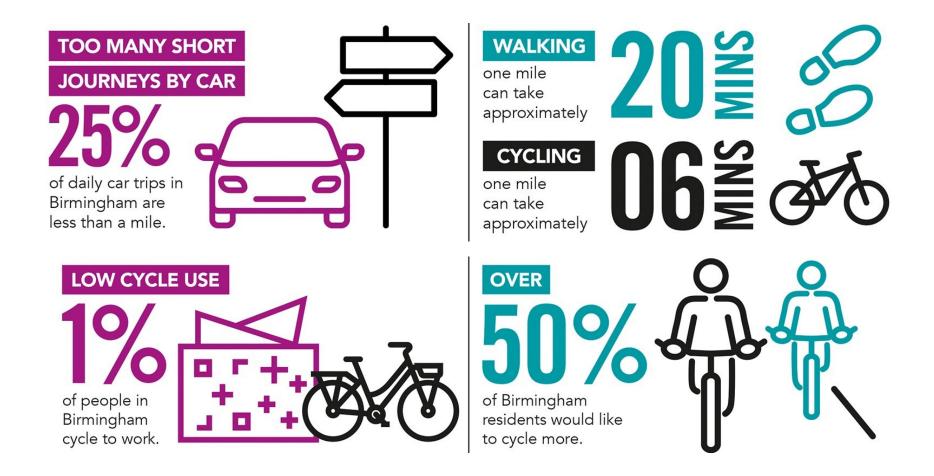
## **Policy context**

- Birmingham Transport Plan
  - Key principle: prioritising active travel in local neighbourhoods Walking, cycling and active travel will become the first choice for most people making short journeys in their local neighbourhoods.
- Birmingham Walking & Cycling Strategy and Local Infrastructure Plan
  - Key aim: To make walking and cycling the everyday choice for local journeys and leisure activities, as part of a safe and integrated transport network for Birmingham.
  - Objective: Develop a great city for walking and cycling, providing safe infrastructure, managing traffic, and maintaining streets.
- Emergency Birmingham Transport Plan Active Travel Fund





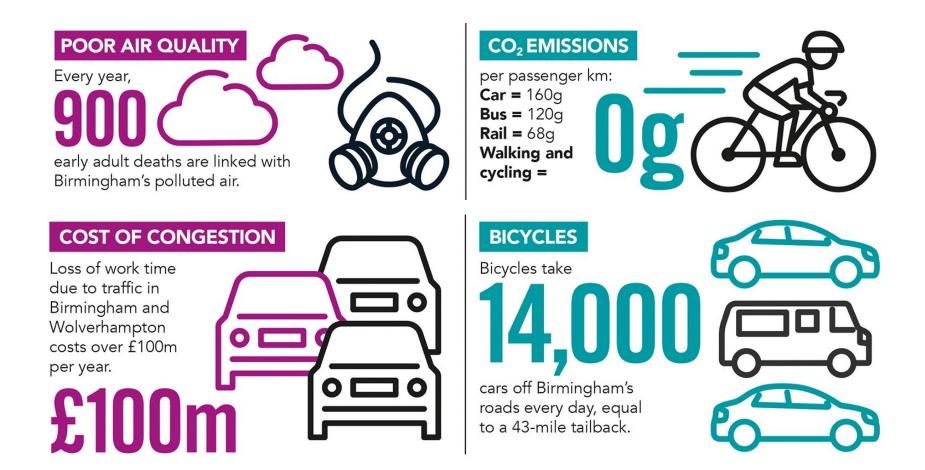
### **Challenges and opportunities**







### **Challenges and opportunities**







### **Challenges and opportunities**

76%

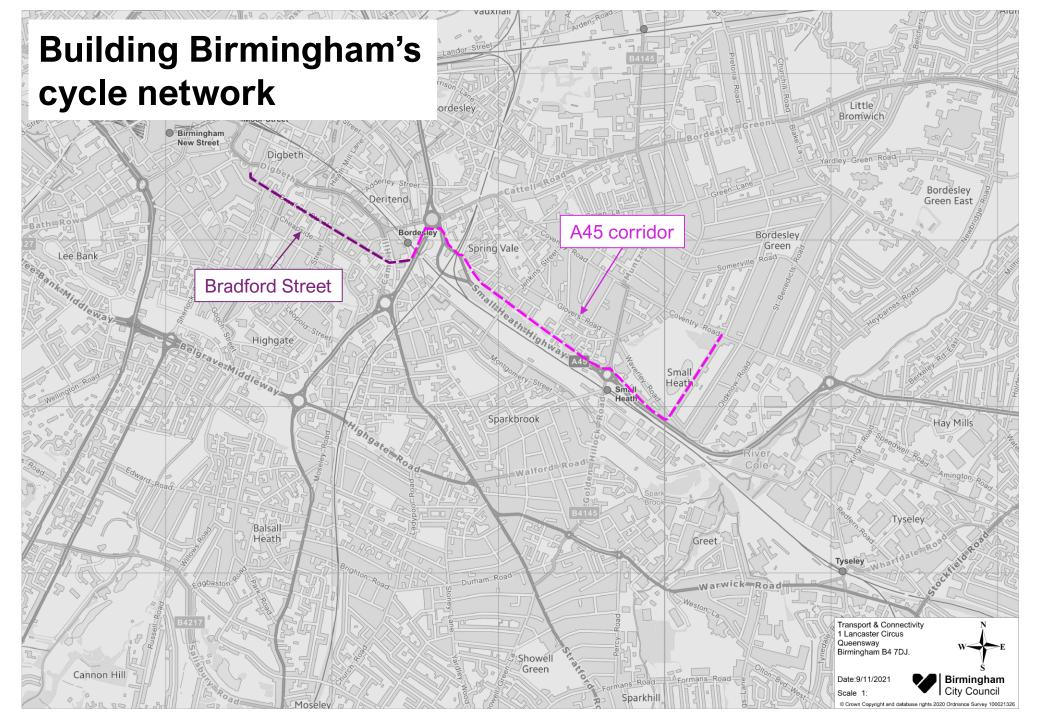
of West Midlands residents think that more cycle tracks along roads physically separated from traffic and pedestrians would be useful to help them cycle more. 65%

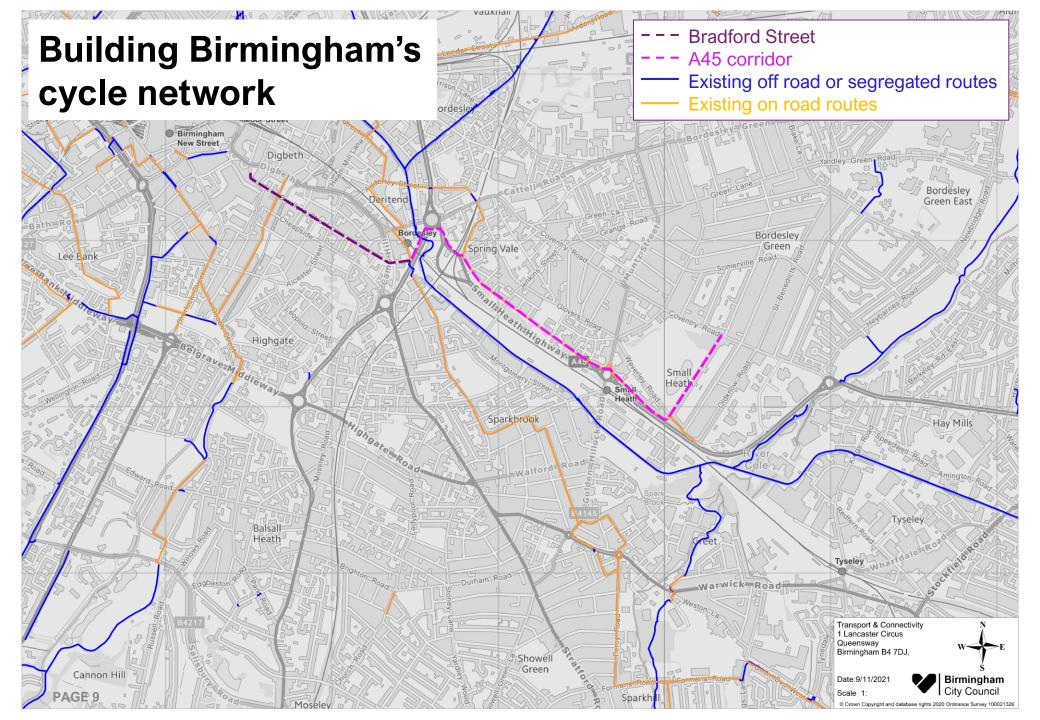
support building more of these tracks, even when this would mean less room for other road traffic.

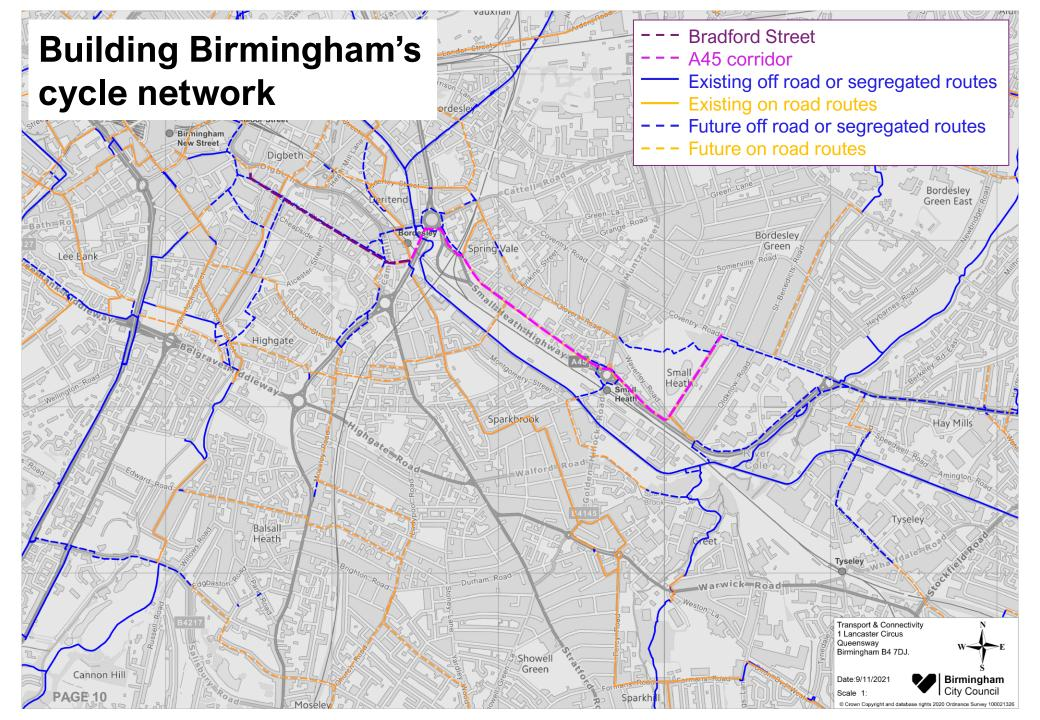




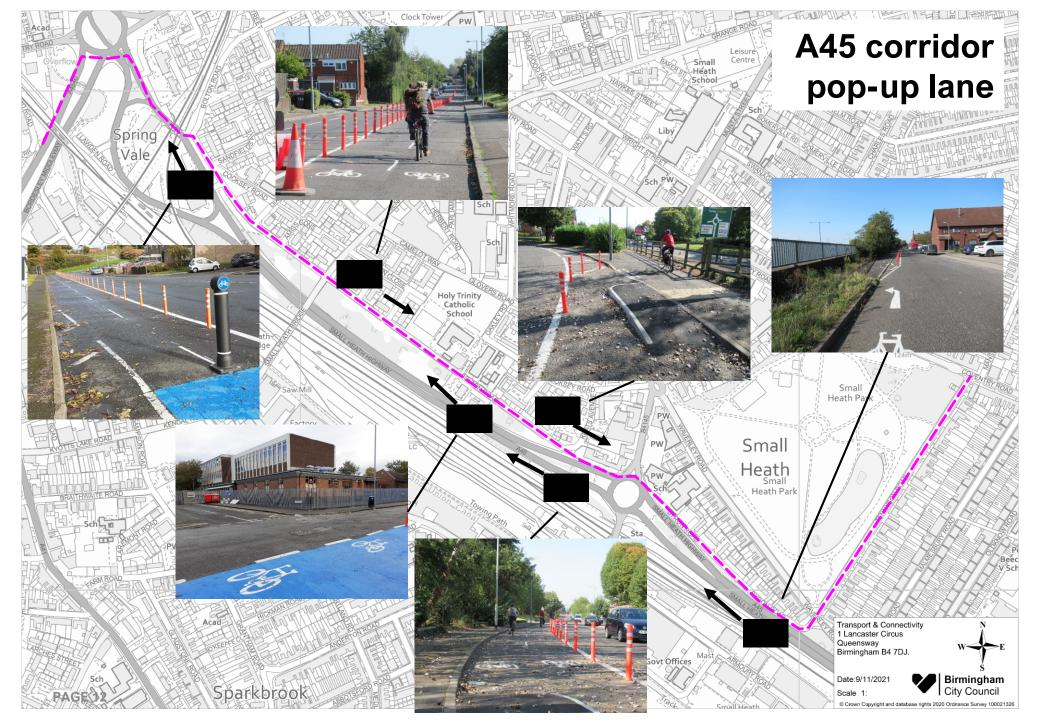












#### Have your say

- www.birminghambeheard.org.uk/economy/bradford-st-cycleroute
- www.birminghambeheard.org.uk/economy/a45-cycle-route
- Questions to <u>connected@birmingham.gov.uk</u>
- Drop in event: 4pm-7pm, Tuesday 23 November 2021
  The Old Library, Digbeth, B9 4AT
- Also consulting on cycle routes:
  - City centre to City Hospital
  - Cannon Hill Park to Moseley
- Links to all consultations at <u>www.birmingham.gov.uk/ATFcycleroutes</u>











@birminghamcitycouncil



@bhamcitycouncil



