
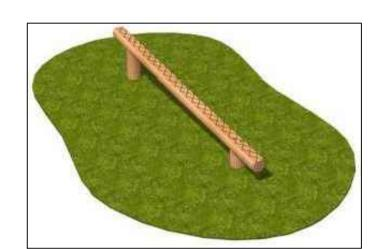


A - Log snake with grass matt safety surfacing



B - Walk and stretch posts with grass matt safety surfacing




C & E - Sloping balance walk with grass matt safety surfacing



D - Rope walk with grass matt safety surfacing



F - Cross rope with grass matt safety surfacing



G - Stepping logs with grass matt safety surfacing



KEY

Existing trees to be

Proposed Location of Timber Trim Trail

retained

Grass matt safety surface



New safety sign

Existing play area

to be retained







Birmingham City Council

CISUTTON COLDFIELD TOWN COUNCIL

Project WITHY HILL PARK IMPROVEMENTS

LAYOUT PLAN FOR TIMBER TRIM TRAIL

80416/LO1 Scale: Drawn by: Check by: Date: Status: Check by: 27/11/201/CONSULTATION

© Crown copyright. All rights reserved. © GeoPerspectives, supplied by Birmingham City Council 100021326 (2014). Bluesky International Ltd Cities Revealed® copyright by The GeoInformation® Group, 2014 and Crown Copyright © All rights reserved.

Do not scale from this drawing.